
## Value Realization From Geo-Enabling Government Services

### Data, is everything



#### **Establish GIS basemap**

#### **Geo-Enable Mainframe**

#### **Build national GIS capacity**

#### **Empower Decision Maker**

#### **Open new business opportunities**

**Geo-Enable Government Services** 

### **Geo-Enablement**

Establishment

Person

### Mainframe



Address

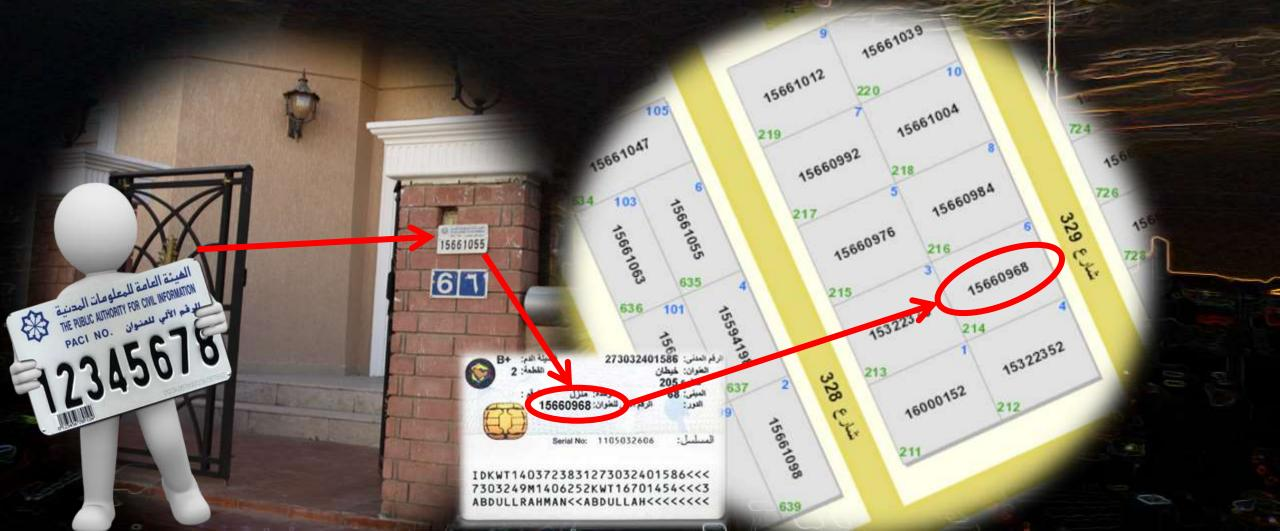
### **Geo-Enablement**



GIS

# Mainframe

### **Putting All Together**



### Derivatives



### **Meeting the Public**







### Figures



### **Added Value Services**

Hyper-Local Traffic map

### Efficiency

## **Economy Support**

## **Human Capacity**

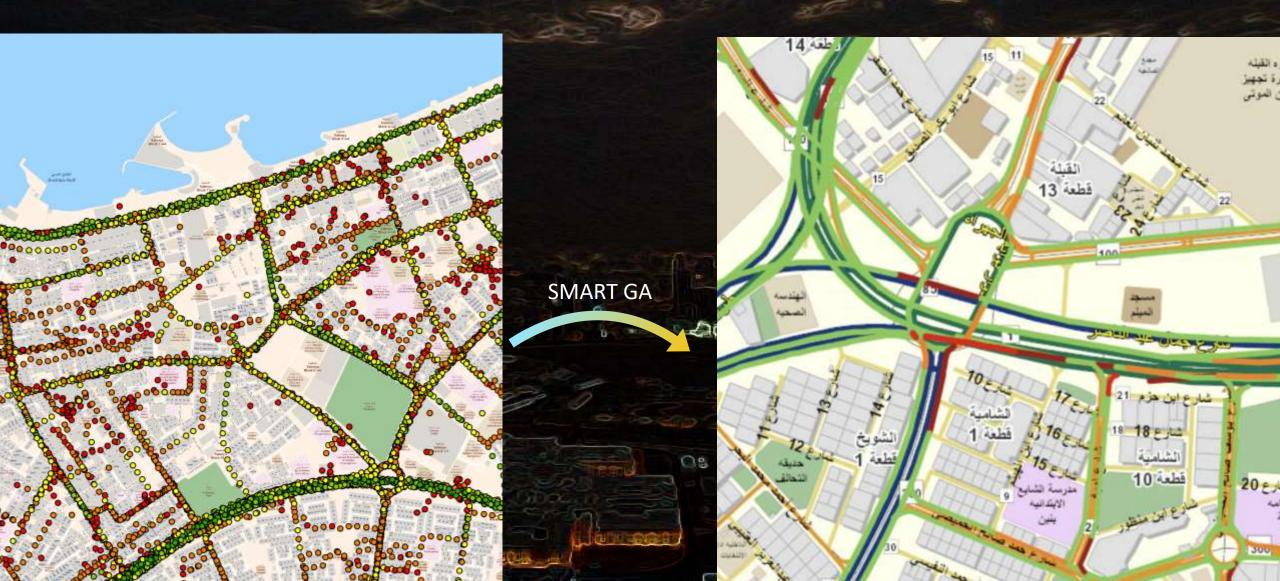


# **Building Hyper-Local Traffic map**

OB

0

### **Figures To Map**



### Efficiency

#### **Automate Internal Workflow**

#### **Utilize GIS based field mobility**

#### **Eliminate User Bias**

#### 2-3 Weeks

### 3 Days

#### Transparency

#### **Reduce Processing Time**

### **Economy Support**

#### **Geo-Enabling business data**

**Location** as a Service

Startups

#### Tracking as a Service

#### Consultation

#### **Cost Reductions**



-



looN

🔽 🖬 Easyapply1

### **Human Capacity**

**GIS** Administrators

**IT** Administrators

Knowledge

4

200000

9

9

4

### Government

5

**GIS** Technicians

GIS Data Management

#### **GIS Developer**

# The Door is Open, The Sky is the limit clear, timely, complete

# THANK YOU

### Maher Karim Public Authority for Civil Information, Kuwait

