

$\circ \circ \circ \circ \circ$

WHERE

WHEN

9 – 11 APRIL 2018

ADELAIDE, AUSTRALIA

CLICK HERE TO KNOW MORE



MALAYSIAN CIVIL DEFENCE FORCE GEOGRAPHICAL INFORMATION SYSTEM (GIS) AS THE TOOL FOR DISASTER MANAGEMENT

BY : LT COL (CD) NOOR AZAM BIN JOHARI MALAYSIAN CIVIL DEFENCE FORCE (MCDF)



Civil Defence history

- 1939 as the Passive defence
- 1952 as the Malaysian Civil Defence Department
- 2016 Ministry Home Affairs to Prime Minister Department
- 1 September 2016 known as the Malaysian Civil Defence Force or

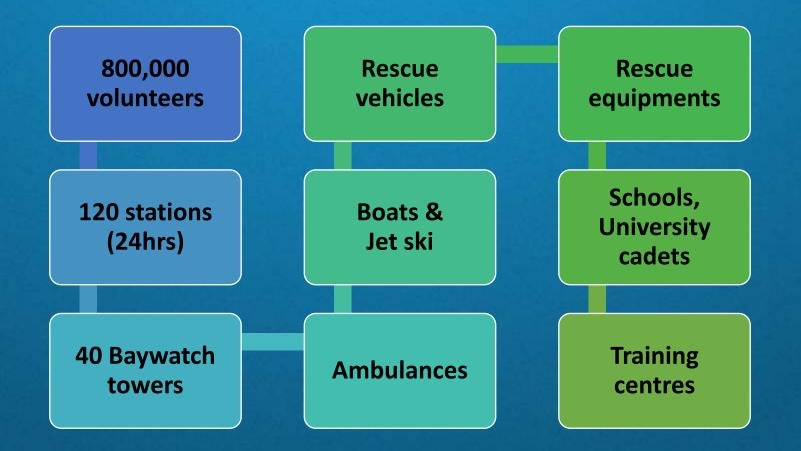
SEDIA · PAI

NTAS-RFR

keseiahteraan negara

" Angkatan Pertahanan Awam Malaysia (APM)"

The Strength of MCDF



SEDIA · PANTAS · BERINTEGRITI

sentiasa siapsiaga demi keselamatan dan kesejahteraan negara!

OBJECTIVE

Reduce impact of disaster.

- 1. Provide training to civilians.
- 2. disaster warning and control system.

SEDIA · PANTAS · BERINTEGRITI

sentiasa siapsiaga demi keselamatan dan kesejahteraan negara!

• 3. shelters during disasters.

respond disasters by.

- 1. Setting up a team (First Responder).
- 2. emergency services.

Provide rehabilitation.

- 1. cleanup disaster areas .
- 2. reconstruction activities in areas.
- 3. counseling to victims.

Function of Civil Defence

- Train people with the knowledge of civil defence
 - enemy threats/emergencies /disasters.
- Rescue, protection and humanitarian services
 - enemy threats, disasters and emergencies.
- Organize training modules and comprehensive for the Civil Defence Force and civilian.

SEDIA · PAI

ahteraan negara

• Establish Civil Defence Force through service and logistics.

Function of Civil Defence

• To identify and assess threats and control risks that could impact the safety of the people and the country.

SEDIA · PA

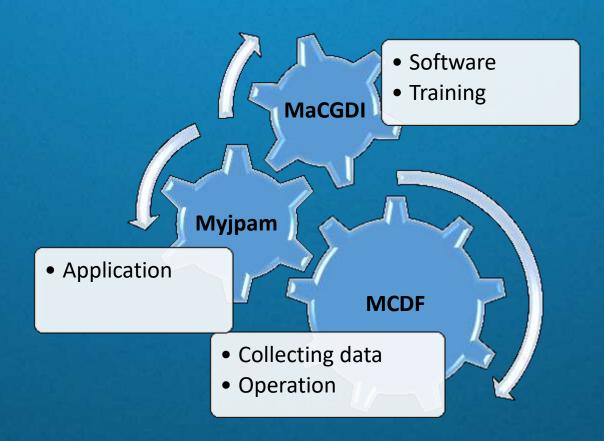
ahteraan negara

- Provide emergency services and humanitarian assistance.
- Disseminate information, advice and warnings to the public
 - any enemy threats, emergencies and disasters.
- Implement and improve the basics of civil defence.
- requisition of assets and facilities, for the purpose of civil defence.

GIS & MCDF

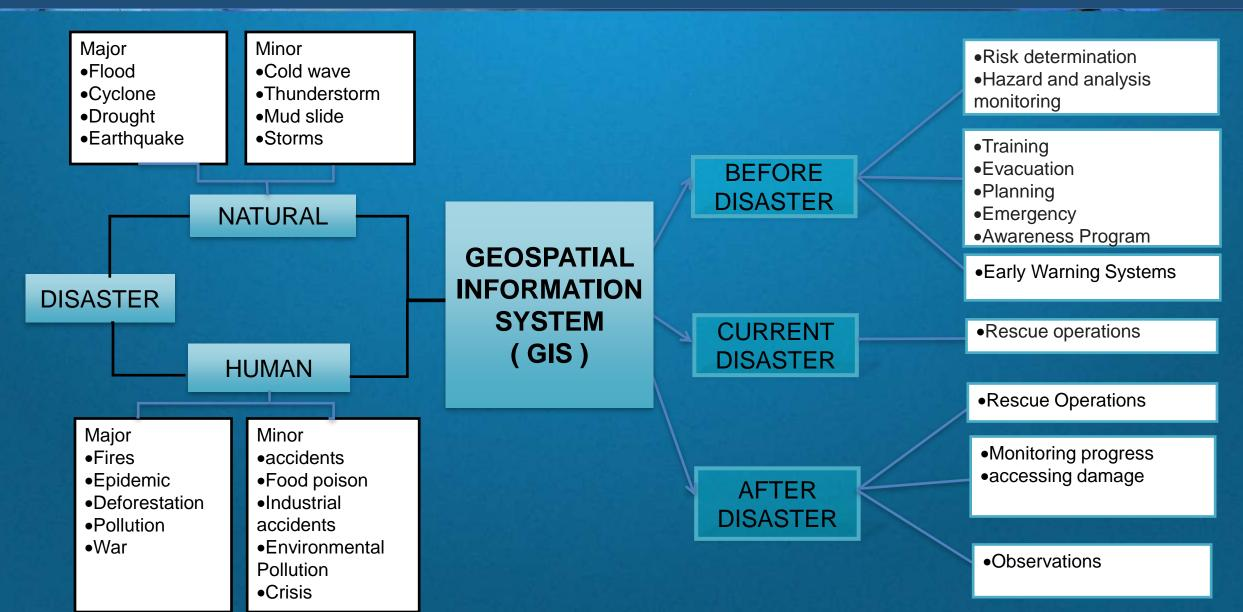
SEDIA · PANTAS · BERINTEGRITI

sentiasa siapsiaga demi keselamatan dan kesejahteraan negara!





Geospatial Information System (GIS) For Malaysian Civil Defence Force





NATIONAL GEOSPATIAL EXCELLENCE AWARD

MCDF GEOSPATIAL ACTIVITIES



SEDIA · PANTAS · BERINTEGRITI sentiasa siapsiaga demi keselamatan dan kesejahteraan negara!



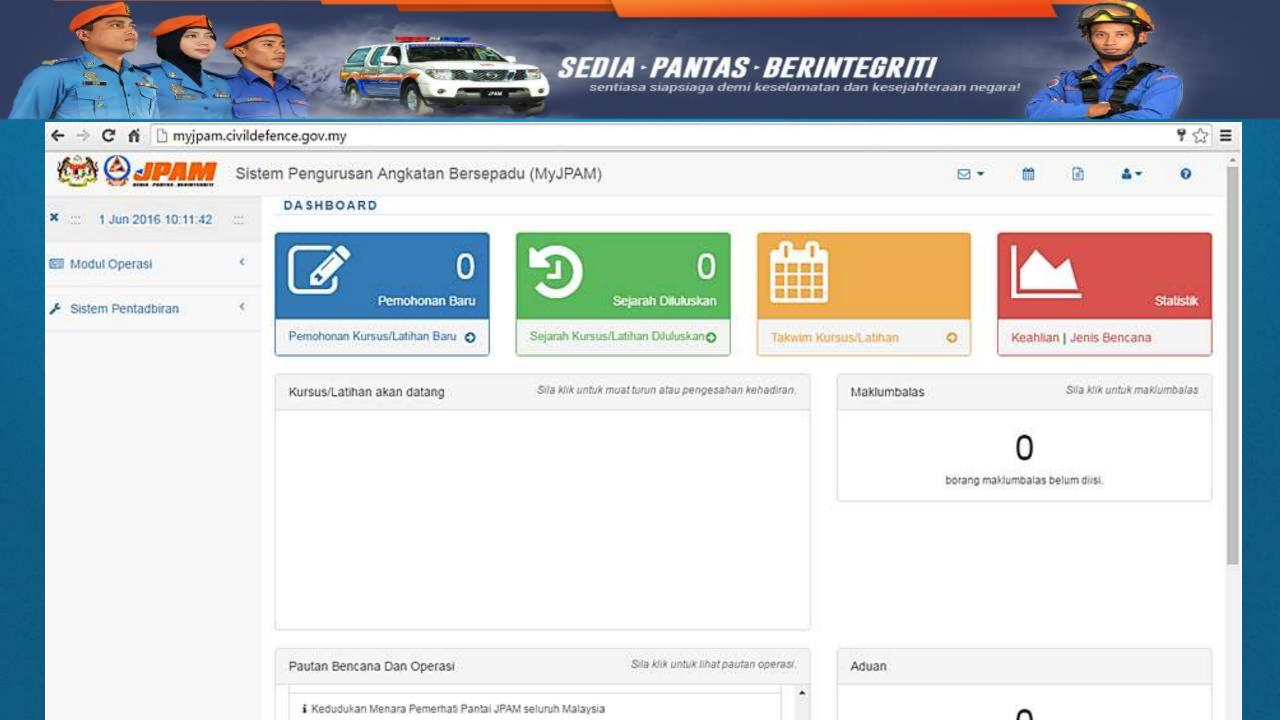
SEDIA · PANTAS · BERINTEGRITI sentiasa siapsiaga demi keselamatan dan kesejahteraan negara!

MYJPAM SYSTEM



i Pautan Cuti 2016

an Pertahanan Av am Malaysia Jalan Padany Tembak, 50556 Kaula Lumpur, Telelan 03-26871300 No Faks: 03-26823626 Gadanyan paparan terbaik Google Chrome dan Marilla Firelas 10 a, ke atas dengan menggunakan resolusi 1200×1024



SEDIA - PANTAS - BERINTEGRITI sentiasa siapsiaga demi keselamatan dan kesejahteraan negara!

← → C fi 🗋 myjpam.civildefence.gov.my

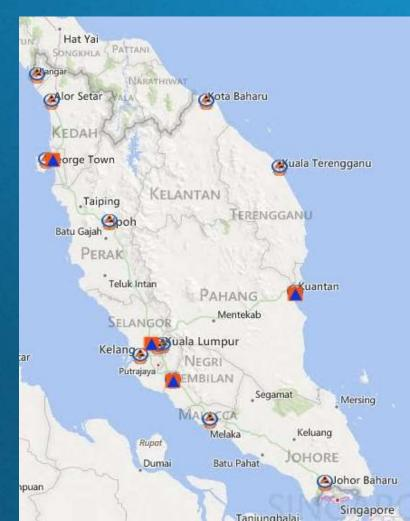
nce.gov.my			۲ 🛣	Ξ
Kursus/Latihan akan datang	Sila kiik untuk muat turun atau pengesahan kehadiran.	Maklumbalas	Sila klik untuk maklumbalas O naklumbalas belum diisi;	
Pautan Bencana Dan Operasi	Sila klik untuk lihat pautan operasi.	Aduan		
Kedudukan Menara Pemerhati Pantai JPAM seluruh Malaysia Kedudukan Points Of interest (POI) JPAM Sabah		•	0	
Kedudukan Pusat Pengumpulan Bantuan Bencana JPAM		Ju	Jumlah aduan baru.	
i Kedudukan Peralatan Operasi JPAM Seluruh Malaysia (Cawangan Kejuruteraan dan Jentera)		· · · · · · · · · · · · · · · · · · ·		1
i Taburan Bencana Bagi tahun 2015				
i Lokasi Ibupejabat Negeri JPAM seluruh Malaysia		•		

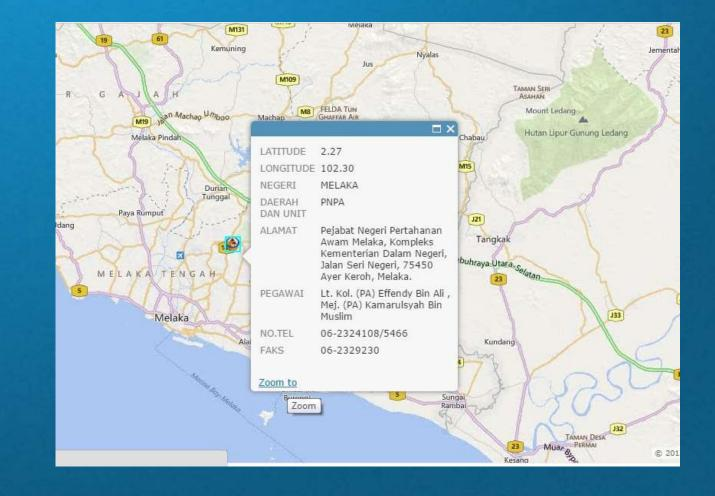
Laporan | Kontingen | Parlimen

.



EXAMPLE

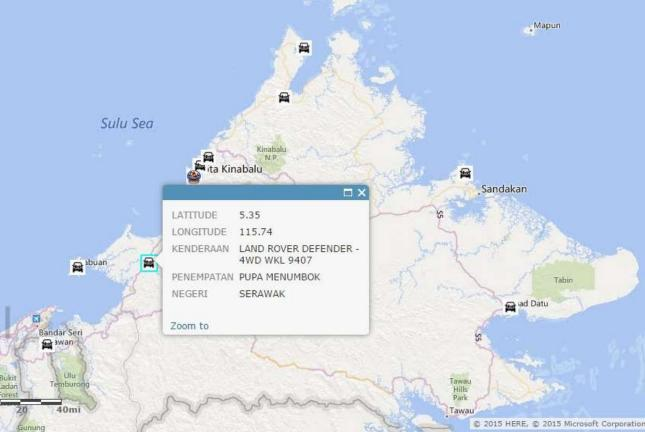






EXAMPLE





SEDIA · PANTAS · BERINTEGRITI sentiasa siapsiaga demi keselamatan dan kesejahteraan negara!

THANK YOU