

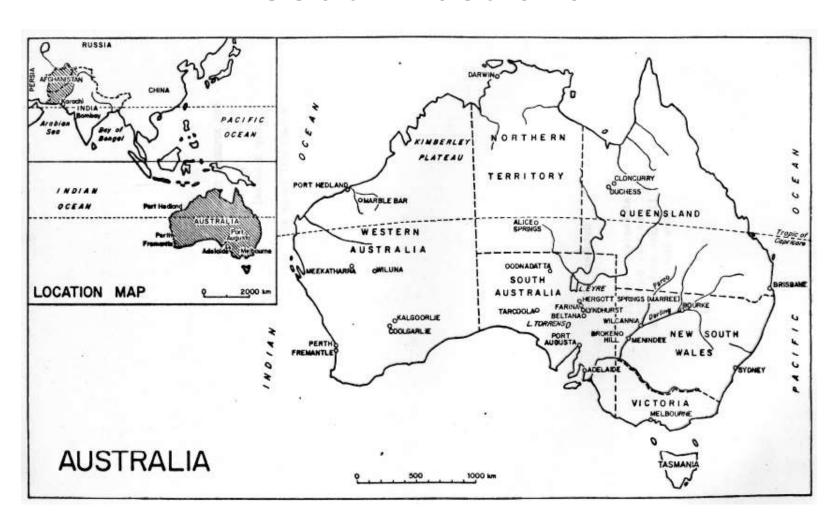
The Identification and Mapping of Historical Afghan Cameleer Mosque Sites in Marree and Farina, South Australia



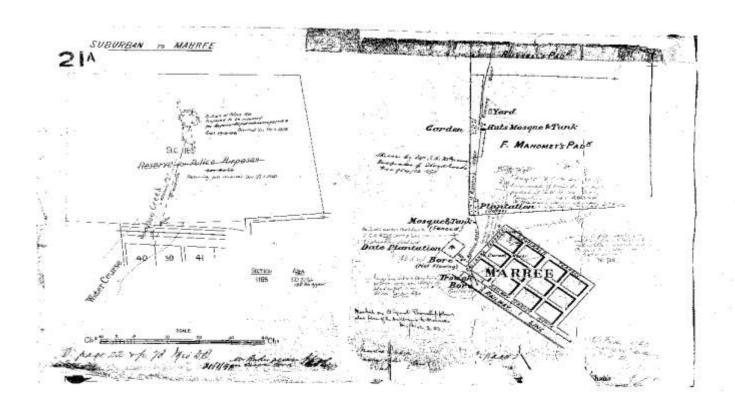
Southern Mosque 1884



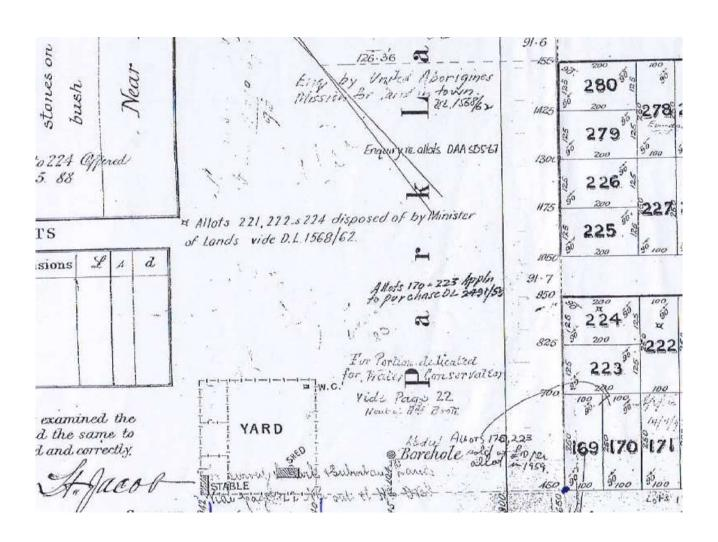
Marree & Farina South Australia



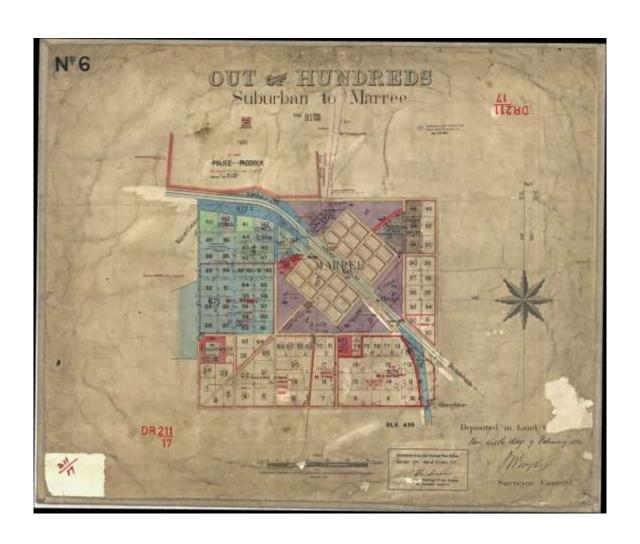
DBP21A



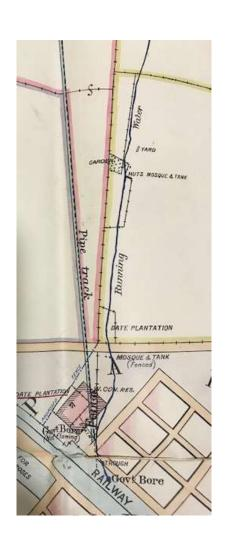
DBP 59 Abdul's Bore



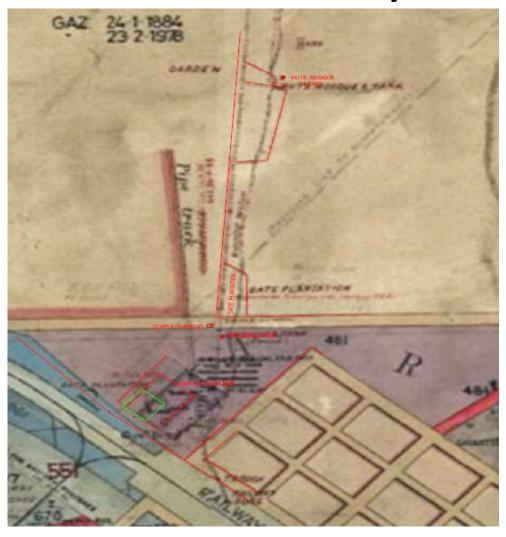
DBP 6



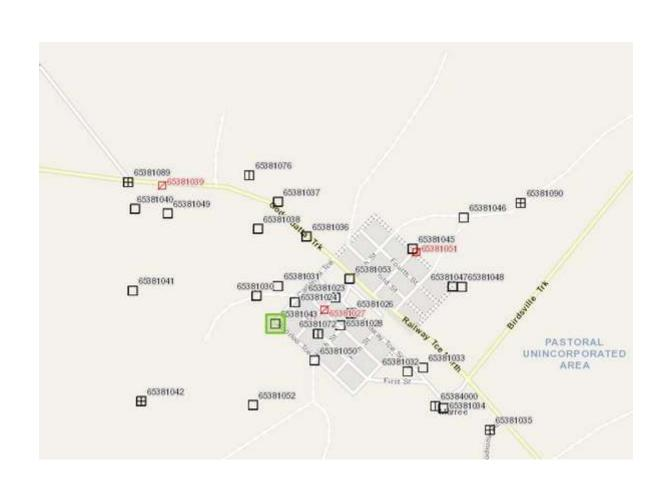
Marree Plot in DR1888/53



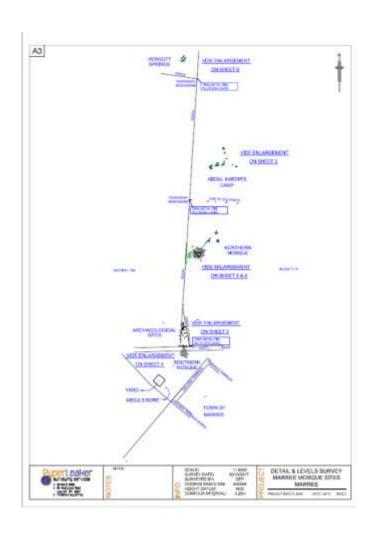
Scan with Boundary Model



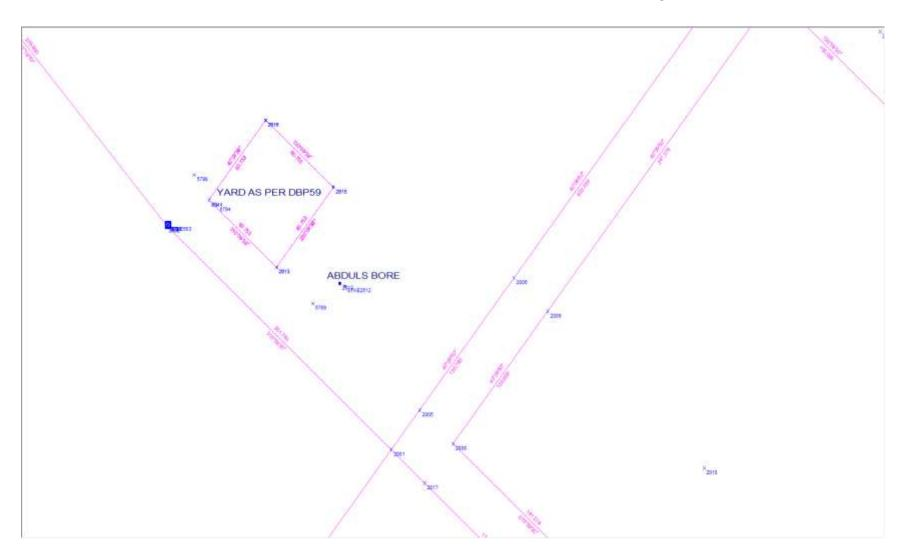
Property Location Browser



Marree Survey Overview



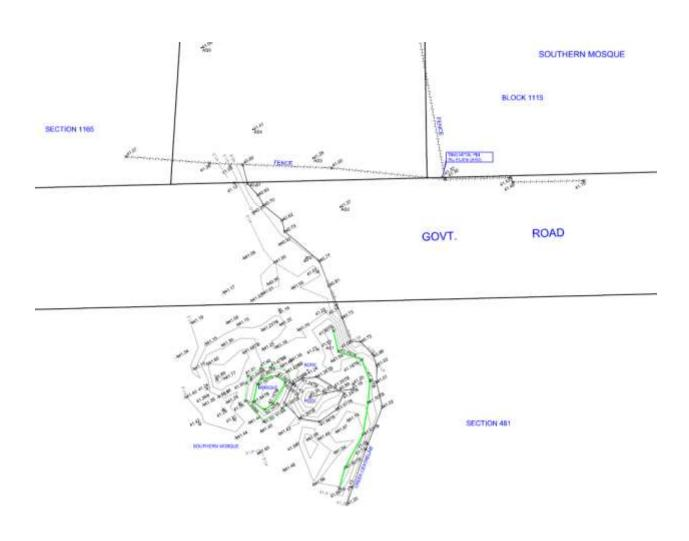
Abdul's Bore and Stockyard



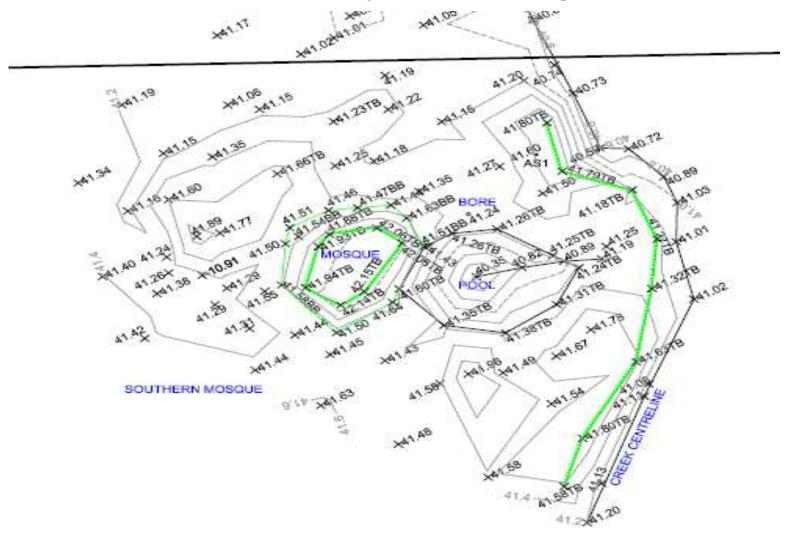
Southern Mosque Site



Southern Mosque Detail Survey



Southern Mosque Enlargement



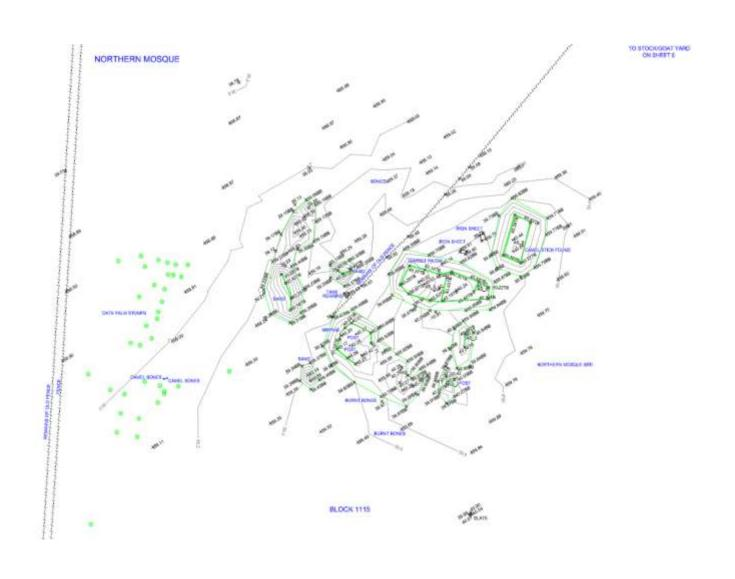
Dr Mizanur Rashid'Rendering



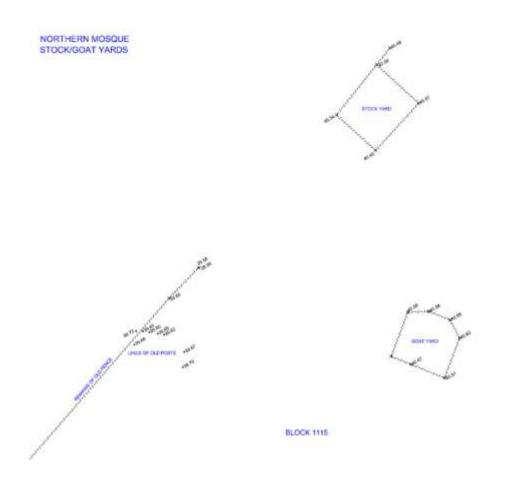
Northern Mosque Site



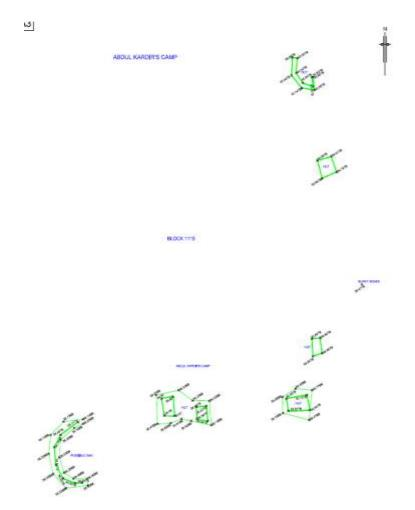
Northern Mosque Detail Survey



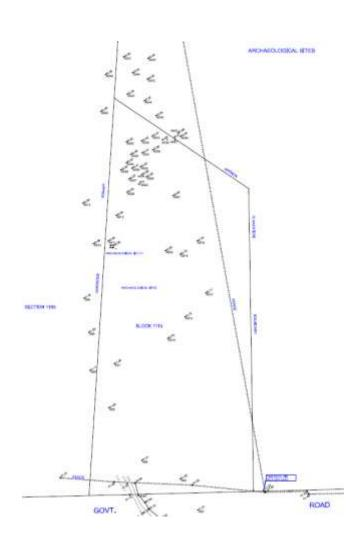
Northern Mosque Stockyards



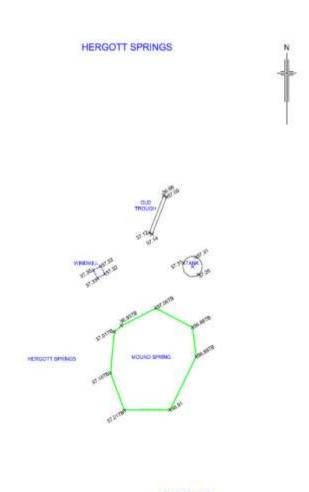
Abdul Kadir's Camp



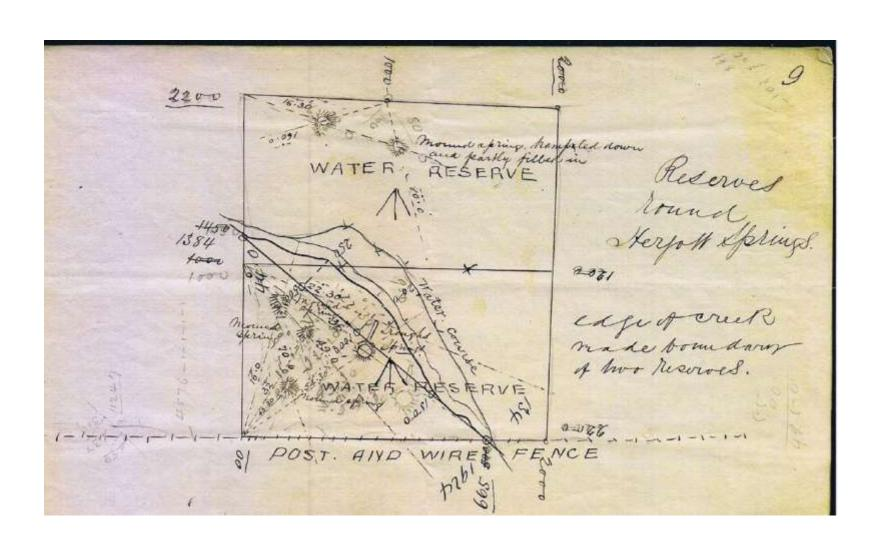
Archaeological Sites



Hergott Springs

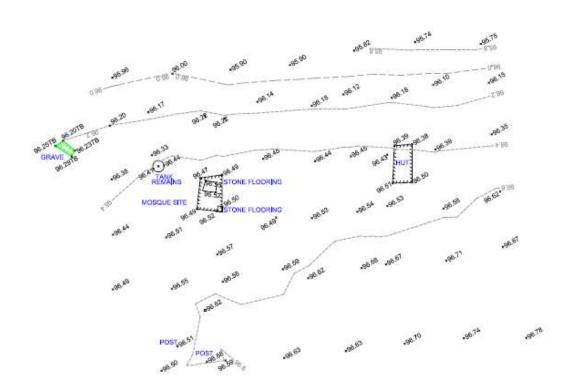


Field Page 9 Hergott Springs



Farina Mosque Site

FARINA MOSQUE SITE



Tom Kruse and the Blitz Truck

