Cloud-Driven Spatial Intelligence

Sandeep K. Singhal Senior Director, Cloud Storage Google

sandeepsinghal@google.com

Data is Everything.

Companies win or lose based on how they use it.

Interminable scale storage and compute.

Location, analytics, and learning.

Cheaper, Faster, More Iterations



Real-World Use Case: *Pre-processing 1PB of Landsat 30,000 CPUs - GCE Preemptible VMs*



April 2015 Cost: \$9,800

September 2016 Cost: \$3,600

July 2017 Cost: \$2,800



Skylake w/ Advanced Vector Extensions Imagery Compression: 38.3% Skylake w/ Advanced Vector Extensions Imagery Expansion: 23.7%



Google Cloud SQL Fully-managed database service makes it



Fully-managed database service makes it easy to set-up, maintain, manage, and administer **MySQL** and **PostgreSQL** databases in the cloud

PostgreSQL

- Vibrant open source community with 15 years of active development
- Strong standards compliance
- Extensibility including powerful geospatial capability

Cloud SQL Automatic Storage Increase

\$	SQL	- Instance details / EDIT & IMPORT & EXPORT O RESTART STOP DELETE
	open-street-maps Master > us-central1-b	PostgreSQL Overview Access Control Databases Backups Operations
		Storage usage + 1 hours 1 day 2 days 4 days 7 days 14 days 30 days
		Jan 30, 8:56 PM
		Total bytes 384G
		2566
		1286
		Jan 30, 3:00 PM Jan 30, 4:00 PM Jan 30, 5:00 PM Jan 30, 6:00 PM Jan 30, 7:00 PM Jan 30, 8:58 PM Jan 30, 8:58 PM

Descartes Labs: Agricultural Models

2015 - US corn production model

Required over 4 quadrillion pixels

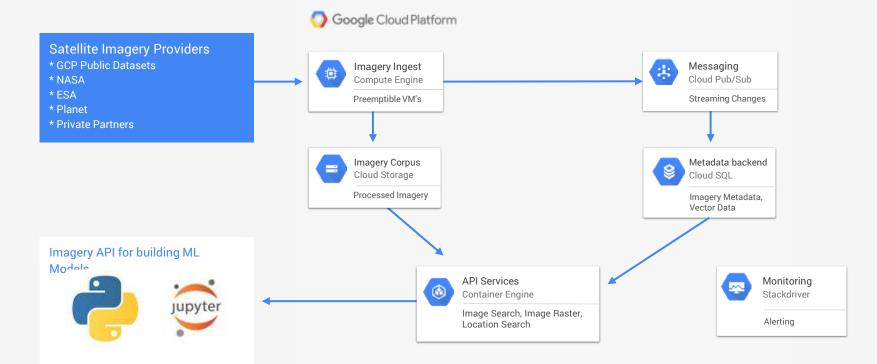
Tested over 1,000 candidate models

Descartes Labs ML team uses the Descartes Labs Platform every day to improve our analytic products and perform analysis for clients

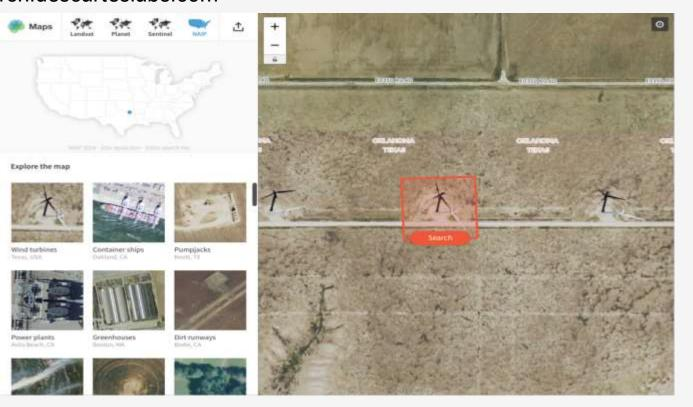


Day of Prediction

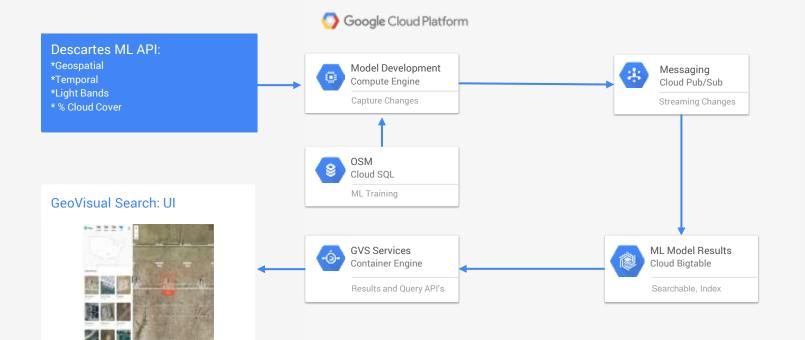
Descartes Labs: ML Platform

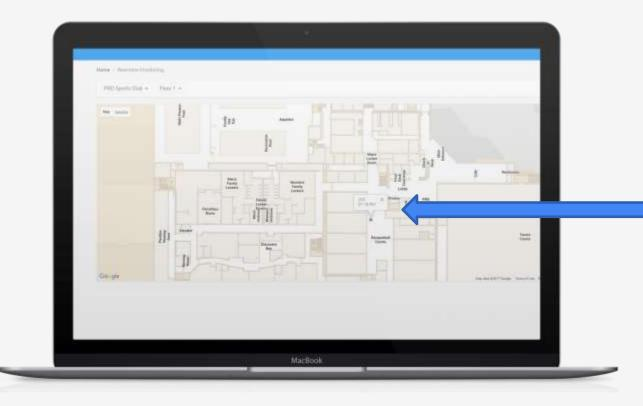


Descartes Labs: Finding a Needle in a Haystack https://search.descarteslabs.com



Descartes Labs: GeoVisual Search





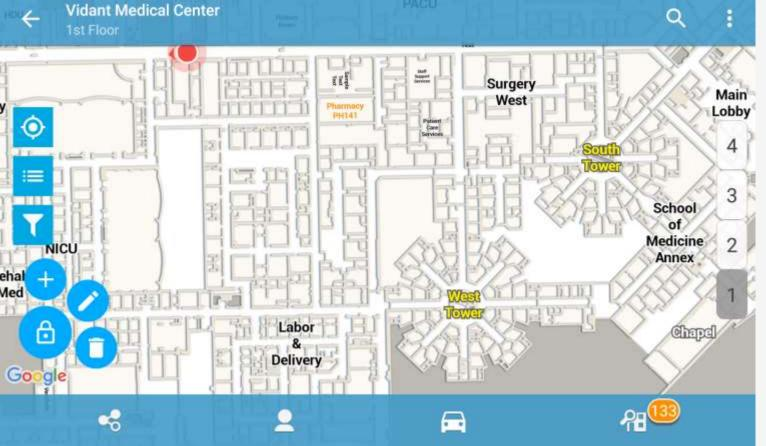
Sports venue security – tracking location of security personnel

(cartogram



Increase sales by tracking queue lengths

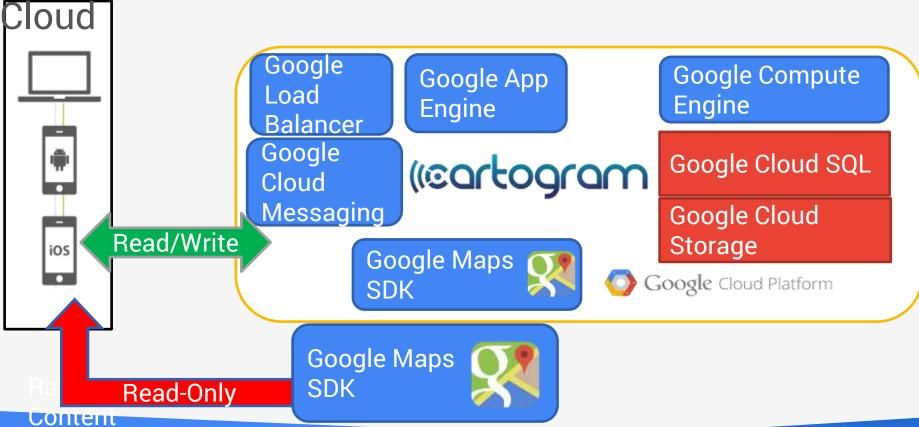
(cartogram



Improve customer service and asset utilization by speeding patients to mobile medical equipment

(cartogram

Integrated Maps Rendering and Analytics in the



Public Geospatial Datasets

https://cloud.google.com/storage/docs/public-datasets/

- <u>Landsat</u>: Multispectral images of Earth's land surface, at 15-60m resolution, from 1982-present
- <u>Sentinel-2</u>: Multispectral images of Earth's land surface, at 10-60m resolution, from 2015-present
- <u>NEXRAD</u>: Dataset from network of 160 high-resolution Doppler weather radars

All available for direct use via Google Cloud Storage APIs, free of charge



Thank you!

https://cloud.google.com/

Interminable scale storage and compute.

Location, analytics, and learning.

Sandeep K. Singhal Senior Director, Cloud Storage Google

sandeepsinghal@google.com

Storage & Database Portfolio



