

Smart Cities: Extending the reach of your GIS

Joanne Loh

Chief Technology Strategist

Esri Malaysia





Those aspirations get translated into actionable, real-world initiatives



Solutions Cross Departments









Enabling Smarter Cities & Communities

Key Departments
Collaboration (PeGIS,
JPBD, MBPP, MPSP,
GTHWI)
500 Layers
> 15 apps

>58K Online map access 100 offline application 40 Agencies & Department Public Citizen

2016

Big Data

Waste Management

Crowdsourcing

Community Engagement

Real-Time

Sharing & Collaboration

Continuous Initiatives

Initiated -

Pilot

Project

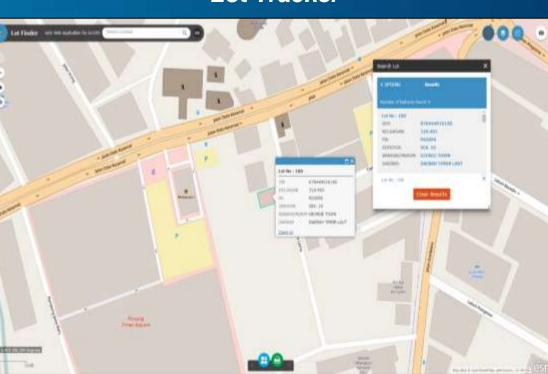
1992

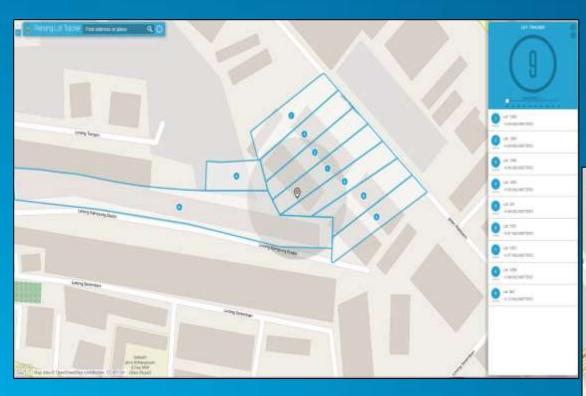
Sample Initiatives – Planning Submission & Land Management





Lot Tracker





Lot Finder

Sample Initiatives – Supporting & Serving the Communities

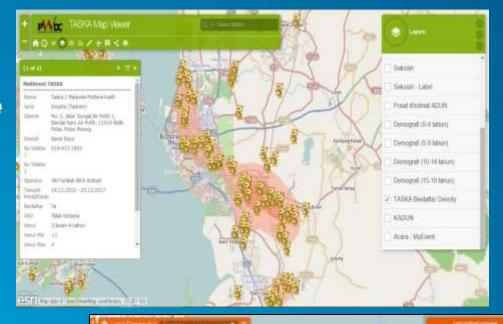
O ER HENNESSEE SE

O CONTRACTOR

O DE PAICHESENS

Detail and Res State 6

Nearest Child Care Centre?



Where to Park?



Nearest Public Facilities?





2002



Big Data

National Geospatial Blueprint

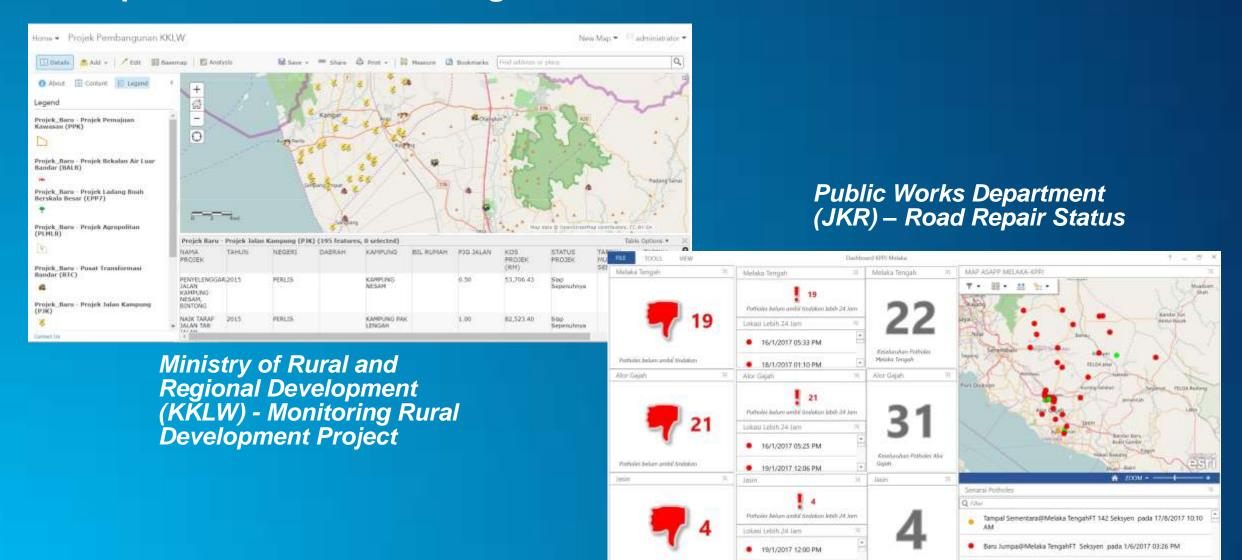
Crowdsourcing

Community Engagement

Real-Time

Sharing & Collaboration

Sample Initiative – Monitoring and Enforcement



Patholes below weekl Nachtiers

24/1/2017 02:22 PM

Kristlyruhan Elabeles Josin

Baru Jumpa@Melaka TengahFT Sekoyen pada 1/6/2017 01:59 PM

Sample Initiative – Environmental Monitoring



Department of Environment (DOE) – Water Quality and Pollution Monitoring



STAY CONNECTED

Visit Esri Booth

Booth #1

Esri Malaysia User Conference

14 November 2017 @ KLCC

Linked In:

Joanne Loh

Contact Me:

jloh@esrimalaysia.com.my

