

3D Reality Documentation in Today's Economy

Malaysia



AGENDA

- INTRODUCTION
- BACKGROUND
- FARO 3D TECHNOLOGIES
- FARO IN MALAYSIA
- CONCLUSION



INTRODUCTION

About us





KEY INDUSTRY/ APPLICATION

- BIM/CIM
 - AEC
 - Heritage
 - BIM
 - O&G
 - Education
- Public Safety
- Product Design



BACKGROUND

 Increasing urbanisation, pressure on existing infrastructure, push for productivity in construction sector and environmental concerns are driving the convergence of geospatial and 3D technologies across businesses. - By Geoff Zeiss



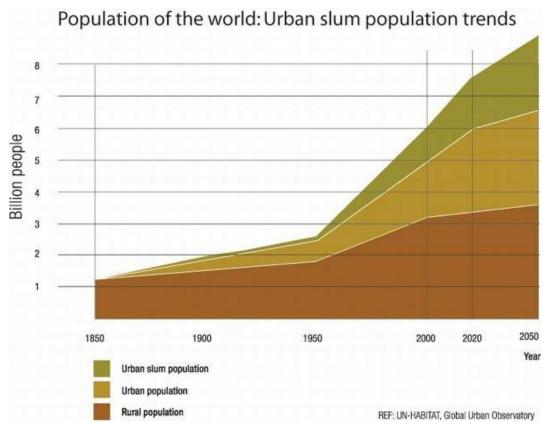


POPULATION DRIVEN DEVELOPMENT

- Over half of the world's 7 billion population lives in cities.
- This proportion is expected to go up as we move toward 9 billion by 2050
- It is a trend that is driving investments in new and refurbished buildings and infrastructure.



POPULATION DRIVEN DEVELOPMENT



BANDWORK FARO

POPULATION DRIVEN DEVELOPMENT

- The world's construction industry, including buildings, electric power, water and wastewater, roads, rail, and sea ports and airports, contributes about \$7 trillion annually, or 10%, to the world GDP
- According to McKinsey, about \$3.6 trillion of this is for narrow infrastructure — transportation, utilities, and public and social infrastructure.
- The remaining \$3.4 trillion is real estate, residential, commercial, and industrial.
- It is estimated that an investment of \$57 trillion in infrastructure (roads and highways, rail, ports and seaports, electric power, water and wastewater and communications) will be required between now and 2030 (or \$3.2 trillion per year) just to support the projected growth in the world economy.



ENVIRONMENTAL CONCERN

Structures can no longer be designed in isolation





ENVIRONMENTAL CONCERN

- Sustainability requires that buildings and other structures be designed in the context of their geolocation,
- This includes prevailing weather patterns, nearby structures and vegetation, zoning regulations and environmental regulations.
- This is key to driving the convergence of geospatial and 3D technologies in AEC.



ENVIRONMENTAL CONCERN





Labor

Relatively high


digitization

McKinsey Global Institute industry Relatively low digitization digitization index; 2015 or latest available data Digital leaders within relatively undigitized sectors Assets Usage Sector ICT² Media Professional services Finance and insurance.

Wholesale trade Advanced manufacturing Oil and gas Utilities Chemicals and pharmaceuticals Basic goods manufacturing Mining Real estate Transportation and warehousing . Education Retail trade Entertainment and recreation Personal and local services Government . Healthcare Hospitality Construction

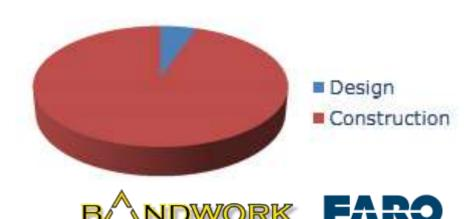


Agriculture and hunting





- People involved in design vs. construction
- Design (pre-construction): 10 million
- Construction: 180 million
- As much as 30% of construction is rework
- 10% of materials are wasted
- Labor is used at 40-60% efficiency



People involved in Design vs. Construction

• WHAT IS IMPORTANT FOR AEC PROFESSIONALS?

- Accuracy
- Confidence that everything is ok when leaving the job-site.
- Data are complete and correct.

Trusted Reality Data



• WHAT IS IMPORTANT FOR AEC PROFESSIONALS?

Trusted Reality Data

 Bring ready to use data into the software that the customer is familiar with Integration into Exisitng Workflow



• WHAT IS IMPORTANT FOR AEC PROFESSIONALS?

Trusted Reality Data

• Ease of Use

Automation

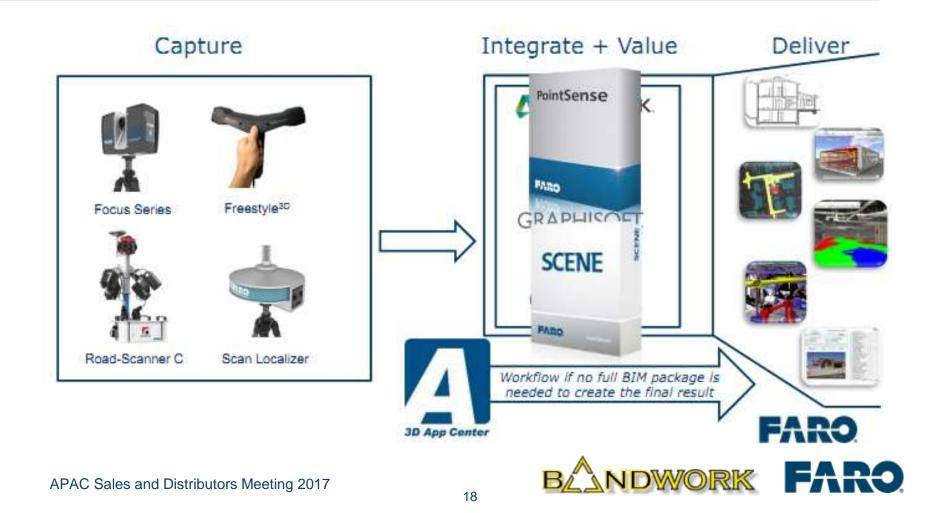
Get Questions Answered Easily

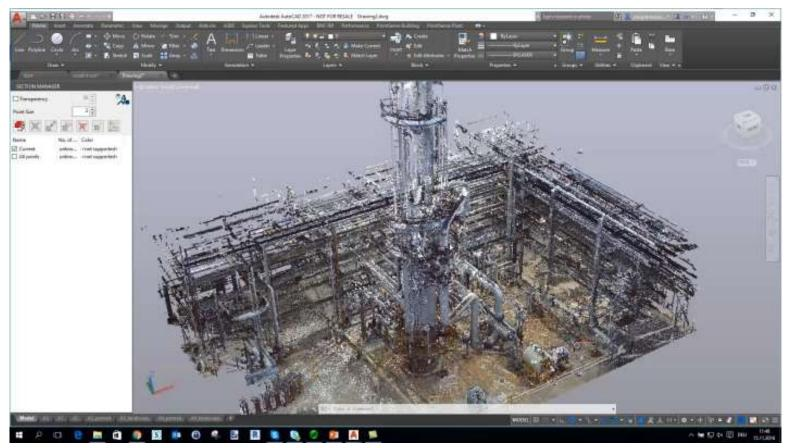
17

Integration into Exisitng Workflow















SCENE - Onsite Registration

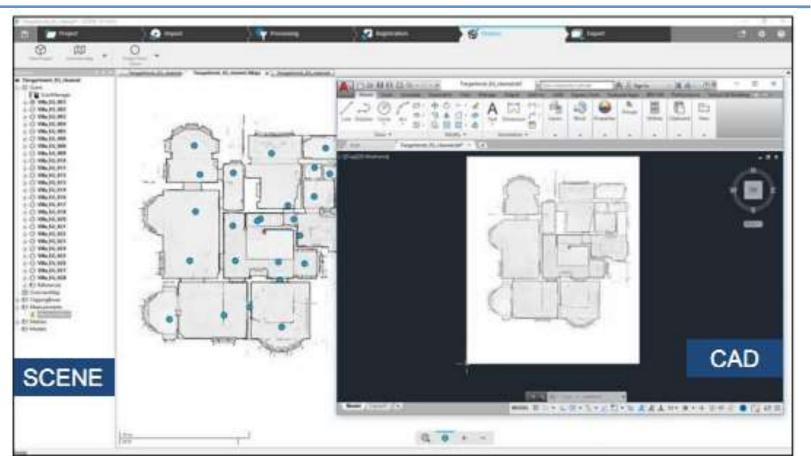


300

SCENE - Overview Map










VR Viewer Plug-In

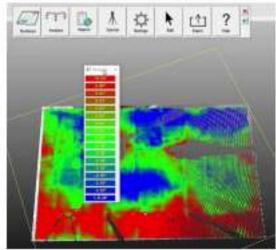






- Tools and processes performed throughout building construction which provide a routine feedback loop to parties involved regarding construction progress and adherence to design specifications
- Also known as Construction QA/QC













BANDWORK FARO



BANDWORK FARO





































BANDWORK FARO






























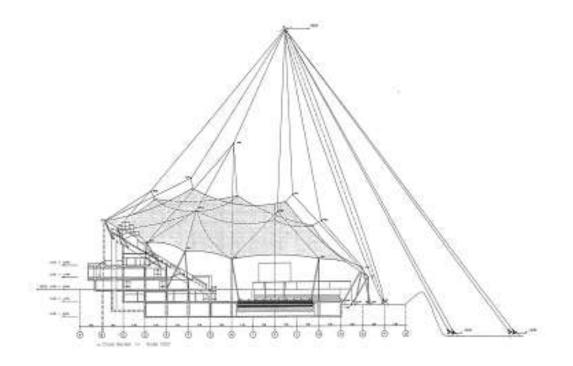




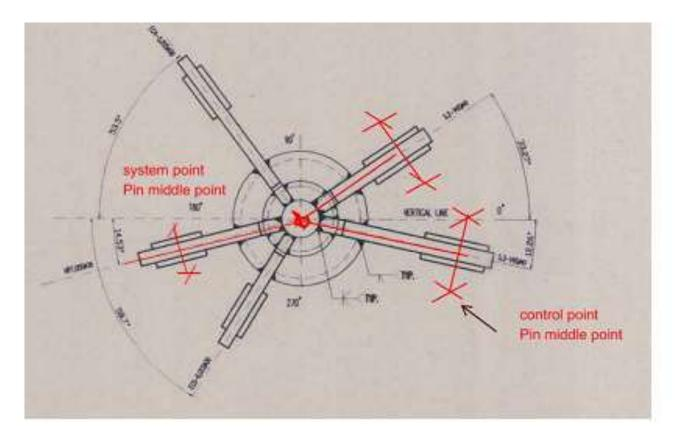


















BANDWORK FARO

Site Survey





Site Survey



Site Survey





• Scanning with mobile crane




















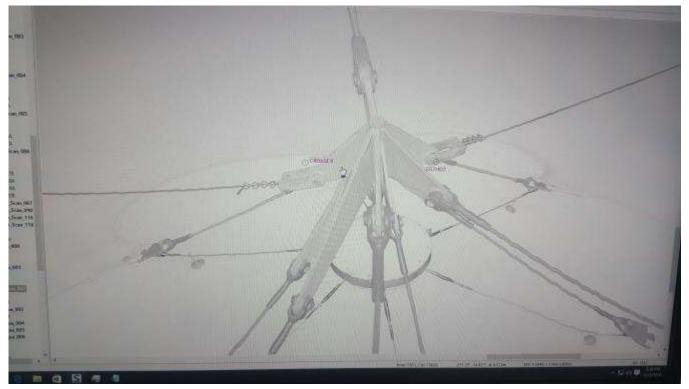


Survey Report





Survey Report



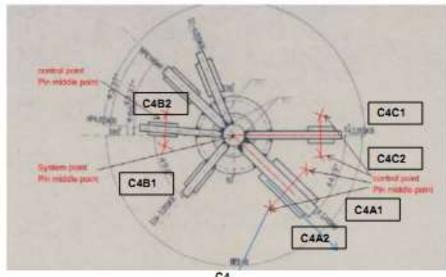


Survey Report





Survey Report



C4

Point C4	Position X	Position Y	Position Z
C4A1	54.3553	-14.7349	9.3258
C4A2	54.2061	-14.8974	9.3197
C4B1	53.7010	-14.6376	10.0632
C4B2	53.7111	-14,4852	10.0674
C4C1	54.4148	-14.4964	9.5155
C4C2	54.4083	-14.6753	9.5049






Construction Layout & Augmented Reality



Tracer Laser Projector





Construction Layout






Augmented Reality with Visual Inspect



Augmented Reality with Visual Inspect





Augmented Reality with Visual Inspect





WHAT DO YOU SEE?







THANK YOU!

